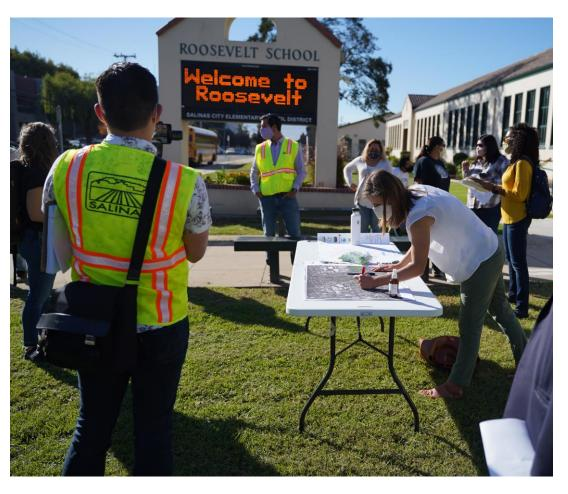


# DRAFT Salinas Safe Routes to Schools Plan

October 5<sup>th</sup>, 2022






















### What We'll Cover

- I. Plan overview & timeline
- II. Vision and goals
- III. Public outreach
- IV. Recommendations overview
- V. Project evaluation
- VI. Plan implementation & next steps





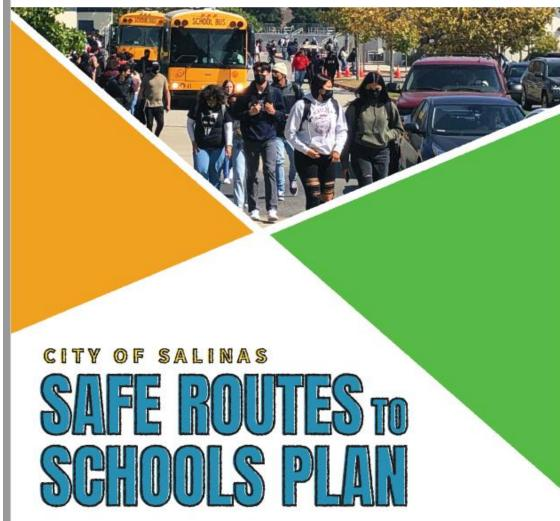
### I. Plan Overview

- 45 schools in Salinas
- 2020 2022
- Funded by Caltrans Planning Grant
   & Measure X
- Partnership between TAMC, MCHD, Ecology Action, City, and 4 school districts









UNDED BY:

IN PARTNERSHIP WIT







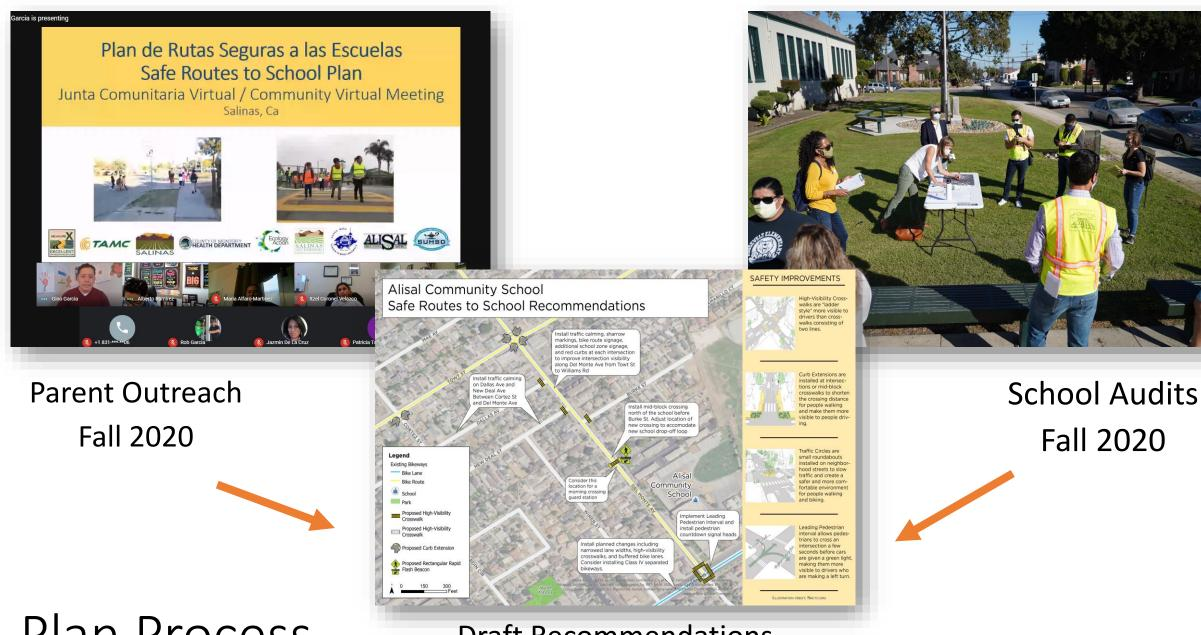













Plan Process

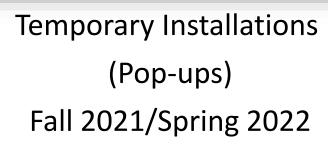
**Draft Recommendations** Winter 2020



Parent Feedback on Draft Recommendations Spring 2021







Final Plan Late 2022

## Vision and Goals

I CAN: walk to bike or school safely

I HAVE: the skills and confidence I need to travel to school safely without using a car.

**I KNOW**: that my trip to school helps our environment, builds healthy habits, and saves my family money.

**I AM**: more connected to my neighborhood though my trip to school



**ENCOURAGEMENT**: The majority of children will arrive at school by foot, bicycle, scooter, skateboard, bus, or carpool.

**SAFETY**: Zero collisions involving bikes or pedestrians that result in injury or death.

**EDUCATION**: All children in Salinas will receive traffic safety education.

**ENGAGEMENT**: Engage the community to create safe environments around schools.

**EQUITY**: Ensure all community members have equitable access to schools and Safe Routes to Schools programming.

## III.Outreach Summary



35,000+ Parents Reached

through Parentsquare or social media

2,425 Responses

to online parent survey

1,341 Responses

to draft recommendations survey

**140 Presentations** 

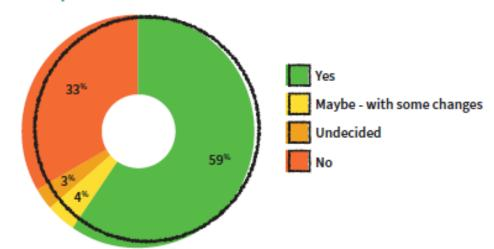
at virtual parent meetings

2 Demonstration projects

on East Alisal Street and McKinnon Street

# Temporary Installation: East Alisal Street

Figure 6. East Alisal Street Installation Survey Data Would you like to see the temporary improvements made permanent?

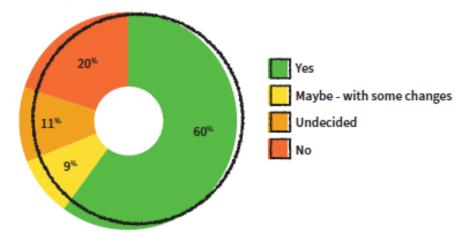






# Temporary Installation: McKinnon Street

Figure 8. McKinnon Street Installation Survey Data Would you like to see the temporary improvements made permanent?





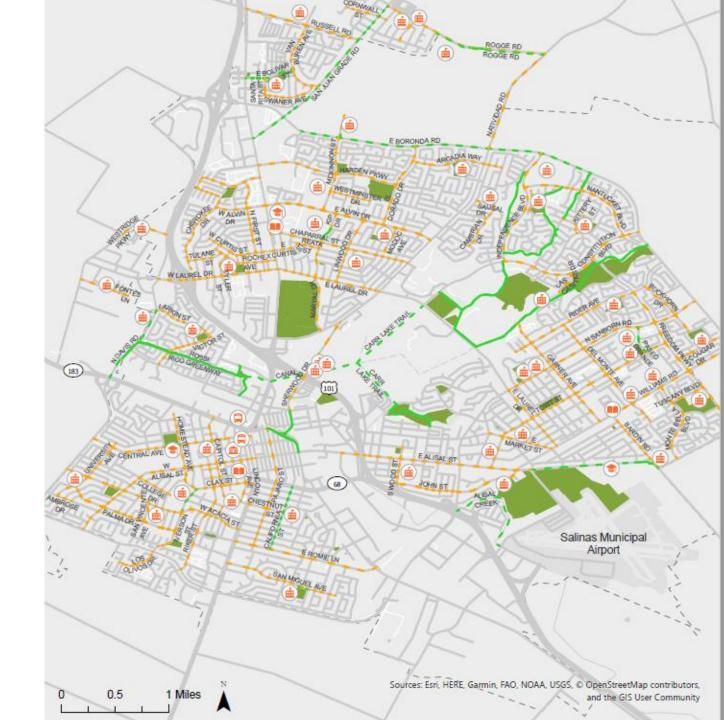


## Safe Routes Corridors

### Safe Routes to Schools Corridors

- Recommended Safe Routes to Schools Corridor
- Recommended Class I Shared Use Path
- Existing Class I Shared Use Path





## IV. Citywide Recommendations

### Citywide Corridor Recommendation

Bikeway

### **Existing Facilities**

Class I Shared Use — Class III Bike Route
Path Class IV Separated

Class II Bike Lane

Class IIB Buffered Regional Bike
Bike Lane Route

#### Recommended Facilities

- - Bike Boulevard

Class I Path

- - Class I or Sidewalk

- - Class II Bike Lane

Class II or Bike Boulevard

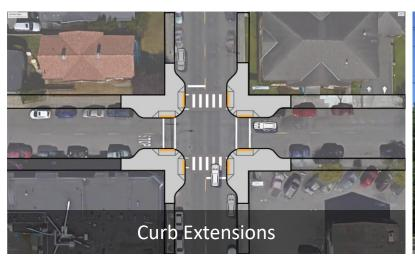
--- Class IIB Buffered

- - Class IIB or Class IV
- • Class III Bike Route
- Class IV Separated Bikeway
- – Class IV or Class I





## Common Infrastructure Recommendations





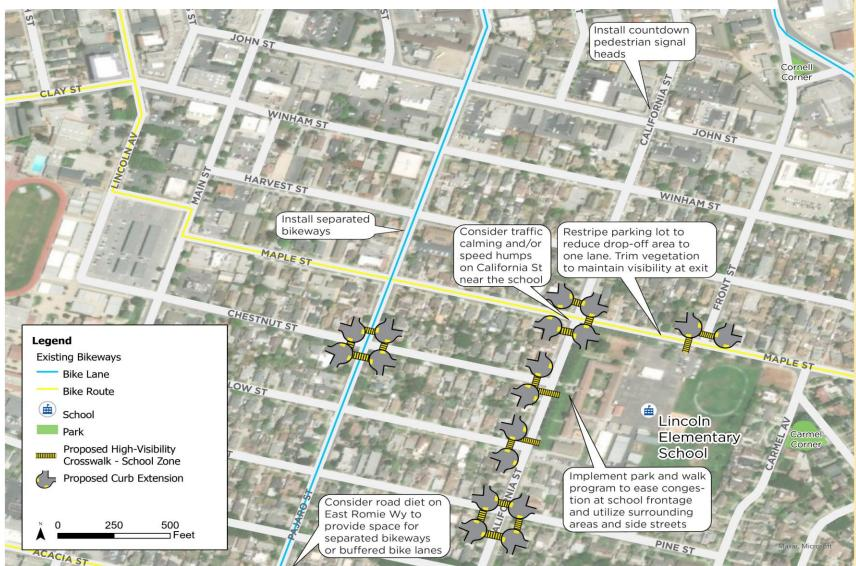








## School Recommendations



#### SAFETY IMPROVEMENTS



High-Visibility Crosswalks are "ladder style" more visible to drivers than crosswalks consisting of two lines.



Curb Extensions are installed at intersections or mid-block crosswalks to shorten the crossing distance for people walking and make them more visible to people driving



Pedestrian Countdown Signal Heads allow pedestrains to see how many seconds remain before the light changes and whether there is enough time to cross safely.

ILLUSTRATION CREDIT: NACTO, ORG

## Program Recommendations

## TRANSPORTATION AGENCY FOR MONTEREY COUNTY (TAMC)

### Education

- Support the Street Smarts traffic-safety education campaign, including information on how to use new infrastructure like roundabouts, Class IV separated bikeways, and pedestrian hybrid beacons.
- Install traffic gardens at elementary schools and parks to provide space for traffic safety education.
- Promote the TAMC program that allows citizens to report sidewalk and bicycle facility hazards on Salinas roadways.

### **Encouragement**

 Work with schools to develop SchoolPool carpooling programs, with incentives for participation such as priority parking spaces and drop-off lanes.

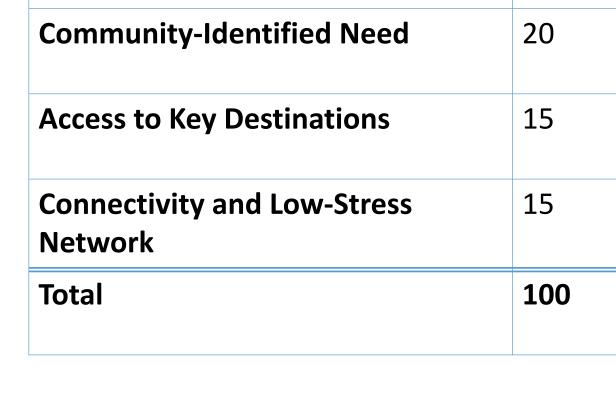
- Develop a bar-code scanner program that notifies parents when students arrive at school.
- Develop a pilot program to structure school drop-off times and locations by grade level and align it with education programs.
- Promote the TAMC Safe Routes website (https://saferoutesmonterey.org/) as a community resource for establishing walking school buses, finding safety information, etc.
- Continue to provide bike and skateboard racks to schools through the Bicycle Secure program.

### Equity

- Design and implement public outreach and engagement that is broadly accessible and provides means for all to participate.
- Provide an equitable share of transportation investments to underserved, racially diverse communities to improve their health, safety, and quality of life.



## IV. Project Evaluation Criteria



**Max Points** 

30

20

Criteria

**Safety** 

**Equity** 



## High-Priority Project List



RANK	SCHOOL	PROJECT NO.	RECOMMENDATION	STREET	CROSS ST 1	CROSS ST 2	TOTAL	EST. COST
1	Sherwood Elementary/El Sausal Middle	SE013/ ESM001	Consider protected pedestrian phases at Alisal/Woods, Alisal/Madeira, and Alisal/Hebbron. Install high-visibility crosswalks and protected bike lanes as outlined in Alisal Vibrancy Plan. Remove on-street parking in front of El Sausal, and shift bus drop-off from Towt to Alisal.	E Alisal St	Kern St	Skyway Blvd	100	\$2,717,020
2	Dr. Martin Luther King Jr. Elementary/ Jesse G. Sanchez Elementary	MLKA008	Short term: Install Class II bike lanes between Laurel and Del Monte. Long term: Widen sidewalk to create multi-use path from Laurel to Garner. Install bike-conflict markings at recreation center entrance and exit driveways. Install raised median with pedestrian refuge islands.	Sanborn Rd	Del Monte Ave	Laurel Dr	90	\$1,799,520
3	Carr Lake Community Day/Mount Toro High/El Puente	CLCD005	Consolidate bike lanes to one side of the road for a two-way cycle track or multi-use path. Upgrade bike lanes on Natividad between Bernal and Boronda to Class IV separated bikeways and install protected intersection treatments at Bernal to facilitate transition to cycle track.	Sherwood Dr	Bernal St	Rossi St	86	\$12,541,180
4	Creekside Elementary	CE016	Upgrade Class II bike lane to Class IV.	Constitution Blvd	Boronda Rd	Indepen- dence	85	\$5,458,680
4	Henry F. Kammann	HFK006	Install Class IV separated bikeways or Class I multi- use path.	W Laurel Dr	Davis Rd	N Main St	85	\$1,200,000
4	Los Padres Elementary	LPE002	Install raised median for entire length of John St with landscaping and lighting. Consider other opportunities for traffic calming.	John St	Salinas St	E Alisal St	85	\$3,879,220
4	Sherwood Elementary	SE012	Install curb extensions and ramps along John St.	John St	S Wood St	Sanborn Rd	85	\$3,102,005
5	Fremont Elementary	FE014	Install traffic calming, sharrow marking, and bike boulevard signage.	Towt St	Market St	Laurel Dr	81	\$550,800
6	Santa Rita Elementary	SRE002	Consider bike boulevard with traffic calming between Main St and Van Buren Ave. Consider street trees. Consider sidewalk widening on south side to install multi-use path.	E Bolivar St	Main St	Van Buren Ave	79	\$1,099,800
6	Virginia Rocca Barton Elementary	VRBE020	Install traffic calming (chicanes and removal of parking at those locations), sharrow markings, and bike route signage.	Del Monte Ave	Rider Ave	Williams Rd	79	\$1,815,600

## V. Plan Implementation

 Projects will be implemented as funding is available

 Opportunity to include bike/pedestrian improvements in Vision Zero integrated maintenance projects





## Next Steps

 Draft plan available for public review and comments, Sept. 22<sup>nd</sup> through Oct. 23<sup>rd</sup> <a href="https://saferoutesmonterey.org/planning-salinas/">https://saferoutesmonterey.org/planning-salinas/</a>

Board adoption of final plan - end of 2022





